

Case study of USA

Daniel R. Roman, Ph.D. NOAA's National Geodetic Survey



Istanbul, Turkey 4-5 May 2018 1



Here's were we are on the agenda ...

- 13:30 14:30 Session 4: Case Studies 1
 - 7) Case Study of Europe (ETRS89 and ERVS)
 - **Dr. Martin Lidberg,** Lantmäteriet the Swedish Mapping Cadastral and Land registration Authority
 - 8) Case study of USA
 - **Dr. Dan Roman,** NOAA National Geodetic Survey National Oceanic& Atmospheric Administration
- 14:30 15:00 Afternoon Tea





Topics


- Current horizontal and vertical datums in USA
 - North American Datum of 1983 (NAD 83)
 - North American Vertical Datum of 1988 (NAVD 88)
- National Spatial Reference Frame of 2022
 - Replaces both NAD 83 and NAVD 88
 - Four Terrestrial Reference Frames based on IGS 14
 - Geopotential Datum based on EGM, aerogravity and surface gravity
 - GRAV-D project for a centimeter geoid provides aerogravity
- How will heights be determined in 2022





A brief history of NAD 83

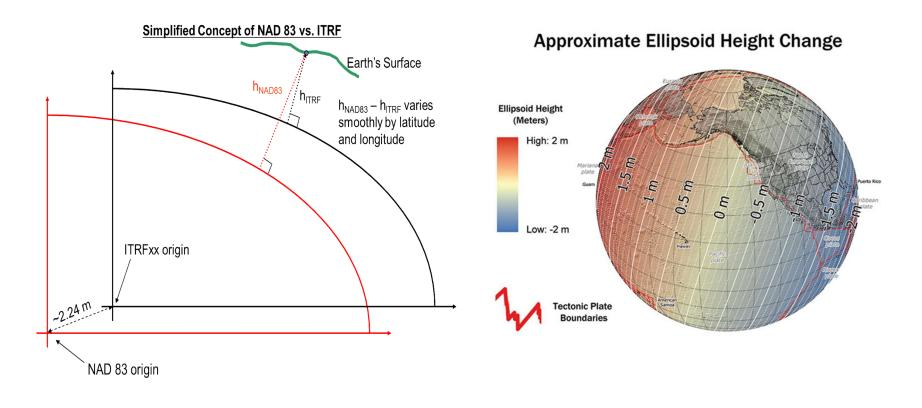
- Original realization completed in 1986
 - Consisted (almost) entirely of classical (optical) observations
- "High Precision Geodetic Network" (HPGN) and "High Accuracy Reference Network" (HARN) realizations
 - Most done in 1990s, essentially state-by-state
 - GNSS based, with classical obs. incl. in adjustments
 - Did NOT use CORS as constraints
- National Re-Adjustment of 2007
 - NAD 83(CORS96) and (NSRS2007)
 - Simultaneous nationwide adjustment (GNSS only)
- New realization: NAD 83(2011) epoch 2010.00



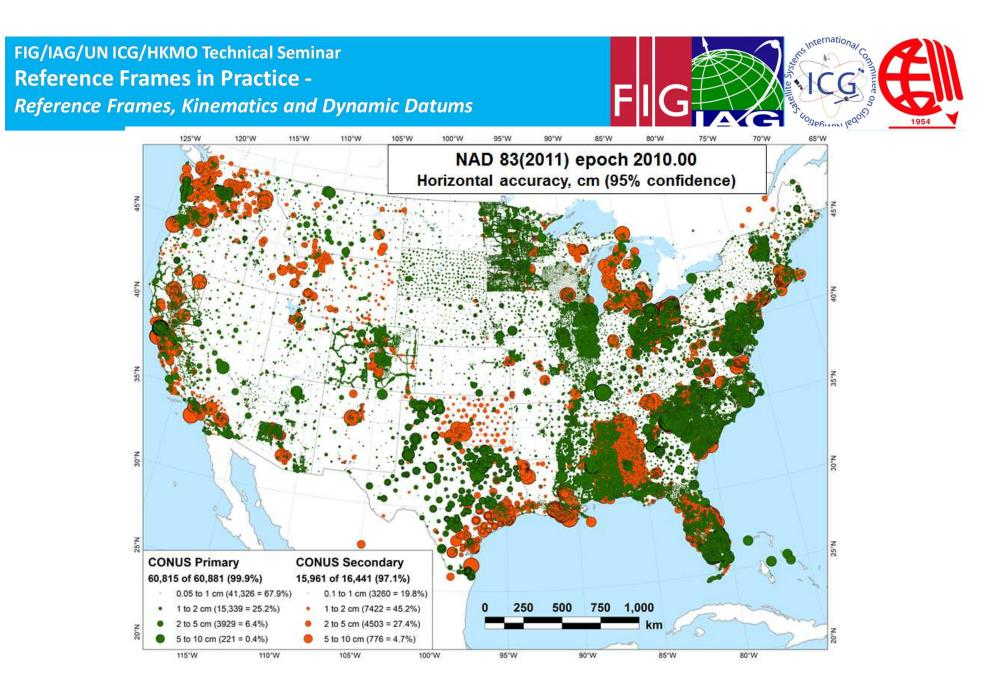




Datum Defect in NAD 83









www.ngs.noaa.gov

Current Vertical Datum in the USA

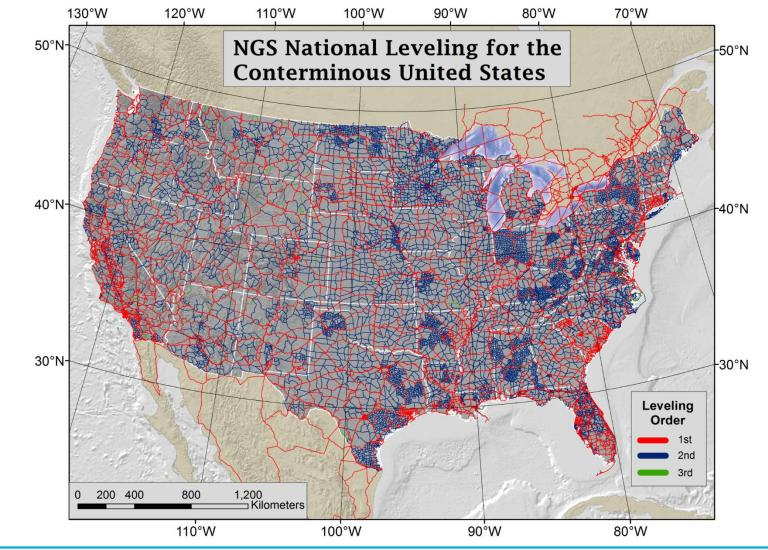


Father Point Lighthouse, Quebec

- NAVD 88: North American Vertical Datum of 1988
- *Definition:* The surface of equal gravity potential to which orthometric heights shall refer in North America*, and which is 6.271 meters (along the plumb line) below the geodetic mark at "Father Point/Rimouski" (NGSIDB PID TY5255).
- *Realization:* Over 500,000 geodetic marks across North America with published Helmert orthometric heights, most of which were originally computed from a minimally constrained adjustment of leveling and gravity data, holding the geopotential value at "Father Point/Rimouski" fixed.

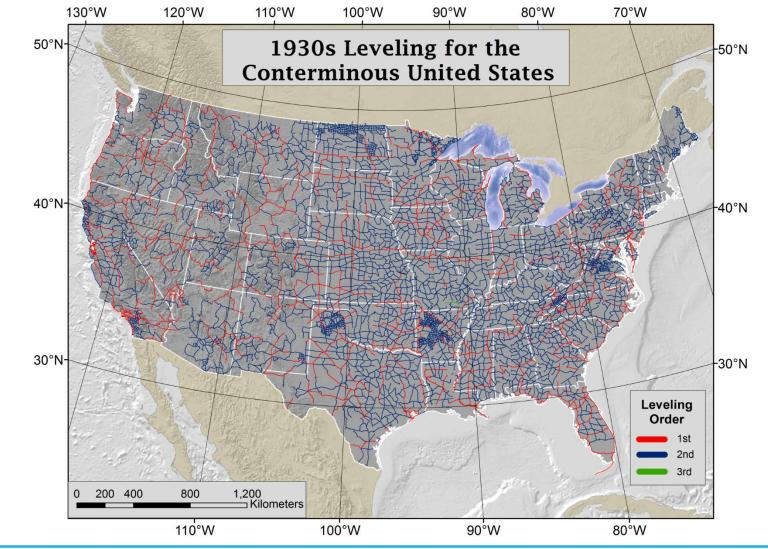
*Not adopted in Canada











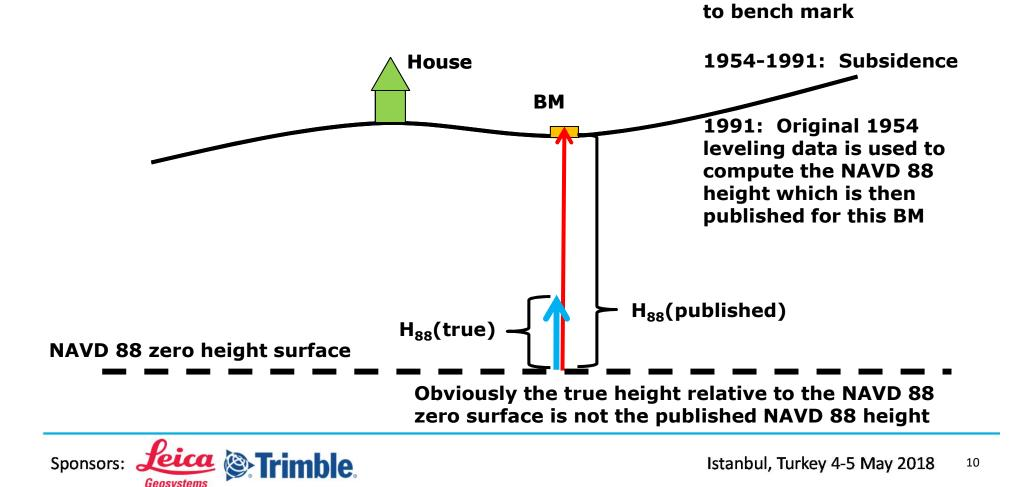


Istanbul, Turkey 4-5 May 2018 9



Subsidence and Bench Mark Height

1954: Leveling Performed



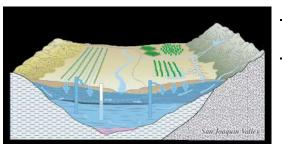
•

Frimble



Bench marks






Sponsors: Leica 🔊

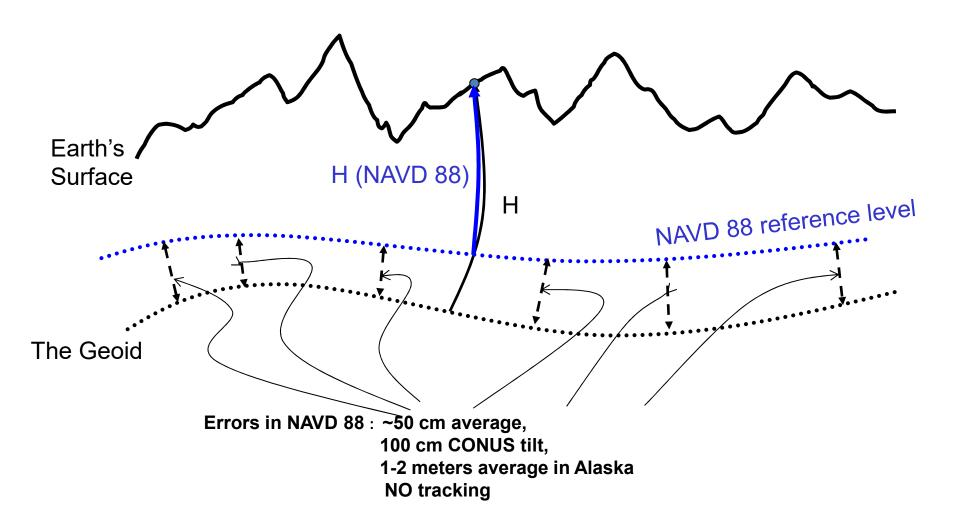


- Are rarely re-checked for movement
- Disappear by the thousands every year
- Are not funded for replacement
- Are not necessarily in convenient places, particularly for GPS measurements
- Don't exist in most of Alaska
- Weren't adopted in Canada
- Were determined by leveling from a single point, allowing cross-country error build up





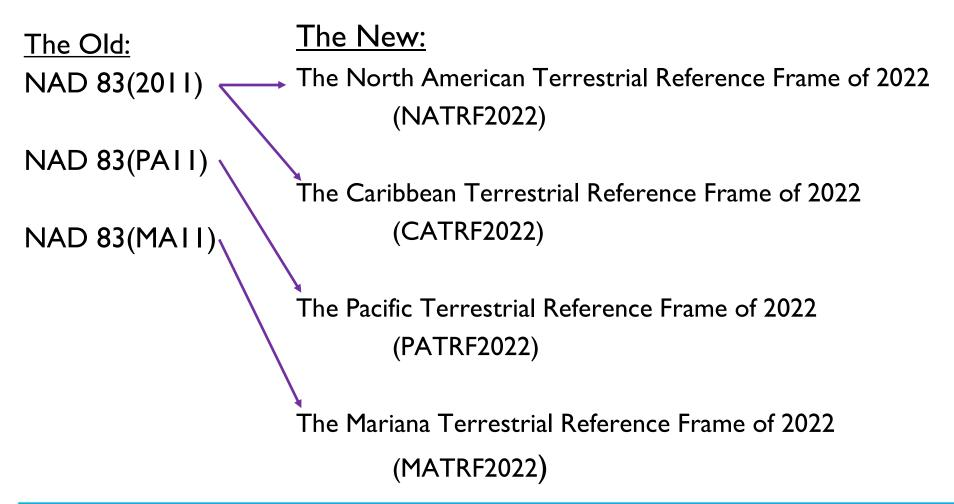








NSRS Modernization: Four New Frames



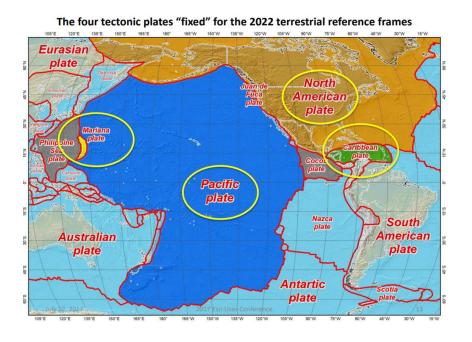




NSRS Modernization

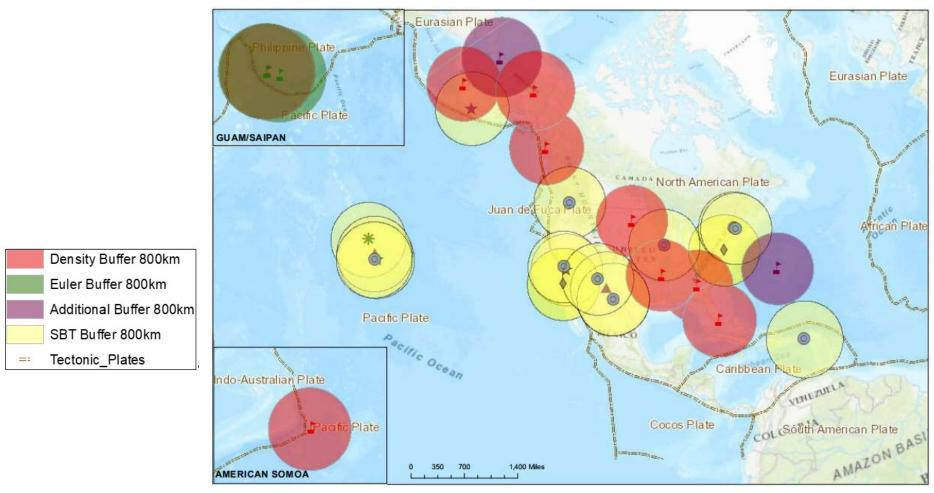
- Densified ITRF model
- Control stations
 - FCORS/IGS sites <=> ITRF
 - Subset chosen for EPP
- Four Frames after EPP
 - CATRF (w/SIRGAS)
 - MATRF (~ w/GGIM-AP)
 - NATRF (IAG 1.3c)
 - PATRF (w/GGIM-AP)
- Intra-Frame Velocity Models







Foundation CORS (IGS sites)

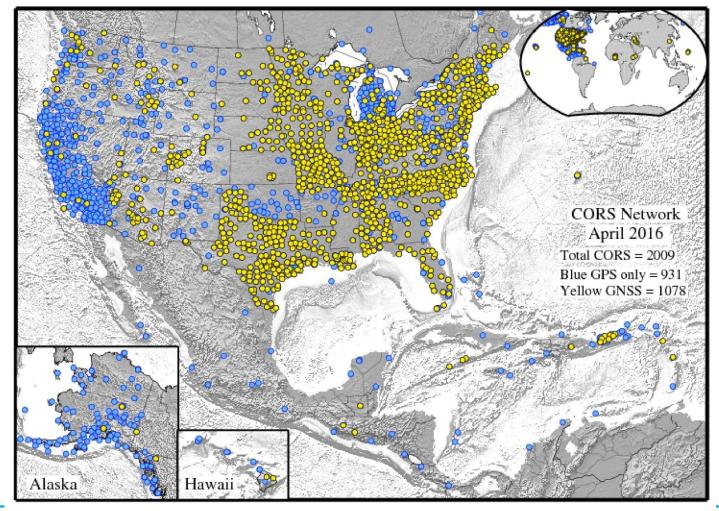




Istanbul, Turkey 4-5 May 2018



CORS Network







NSRS Modernization: NAPGD2022		
	<u>The Old:</u>	
Orthometric Heights	NAVD 88	
Normal Orthometric – Heights	PRVD 02	<u>The New:</u> The North American-Pacific Geopotential Datum of 2022 (NAPGD2022)
	VIVD09	
	ASVD02	
	NMVD03	- Will include GEOID2022
	GUVD04	DEFLEC2022
Dynamic Heights	IGLD 85	GRAV2022
Gravity	IGSN71	DEM2022
Geoid Undulations	GEOID I 2B	IGLD 2020
Deflections of the Vertical	DEFLEC12B	



Istanbul, Turkey 4-5 May 2018 17



xGEOID17

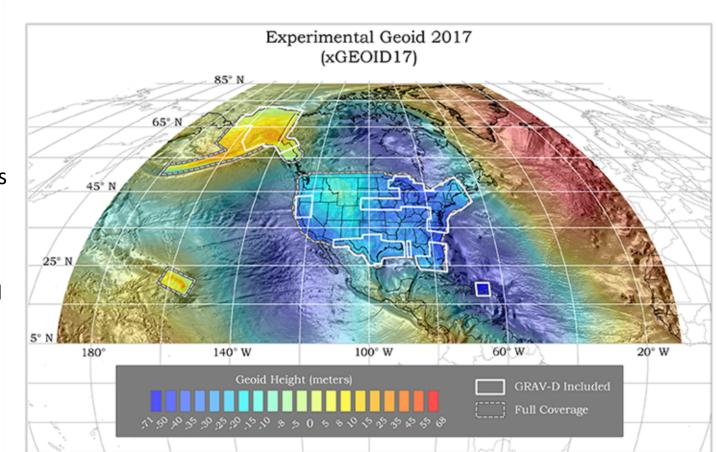
xGEOID models will culminate in GEOID2022

Three total grids

The first will cover as shown to the right

The second will cover Guam & CNMI

The third will cover American Samoa

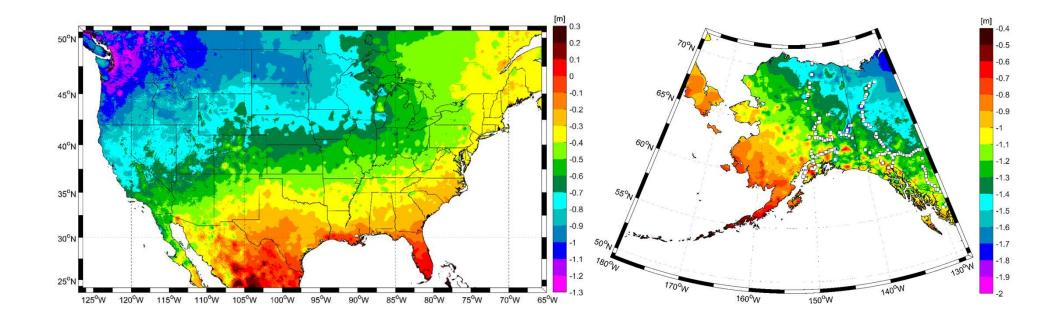


https://beta.ngs.noaa.gov/GEOID/xGEOID17/





Expected changes to orthometric heights







The Future of Leveling

- To develop absolute heights, known heights on passive control must be used. Currently this means a mark of unknown quality
- In NAPGD2022, "known" heights for a leveling survey:
 - Primary: Perform your own GPS survey
 - Yields starting orthometric heights using GEOID2022
 - RTK may be perfectly acceptable!
 - Secondary: Find a "not stale" passive mark
 - "Staleness" depends on the mark





Definitional Relationship



Time-dependencies of <u>ellipsoid heights</u> come from OPUS, where time-dependent CORS coordinates serve as control for your time-dependent GNSS survey. Time-dependencies of <u>geoid undulations</u> are captured in the dynamic component of GEOID2022 ("DGEOID2022"), which will come from the geoid monitoring service, or GeMS.





Tools in Development

- Several tools under development as variants of OPUS Projects
- Control level marks created via GNSS survey and NAPGD2022
- Leveling between these control would be adjusted separately
- A unified adjustment software is being developed to replace GPSCOM, ADJUST, etc.
- Submissions will be entirely online and streamlined
- Replaces Bluebooking/submission process entirely

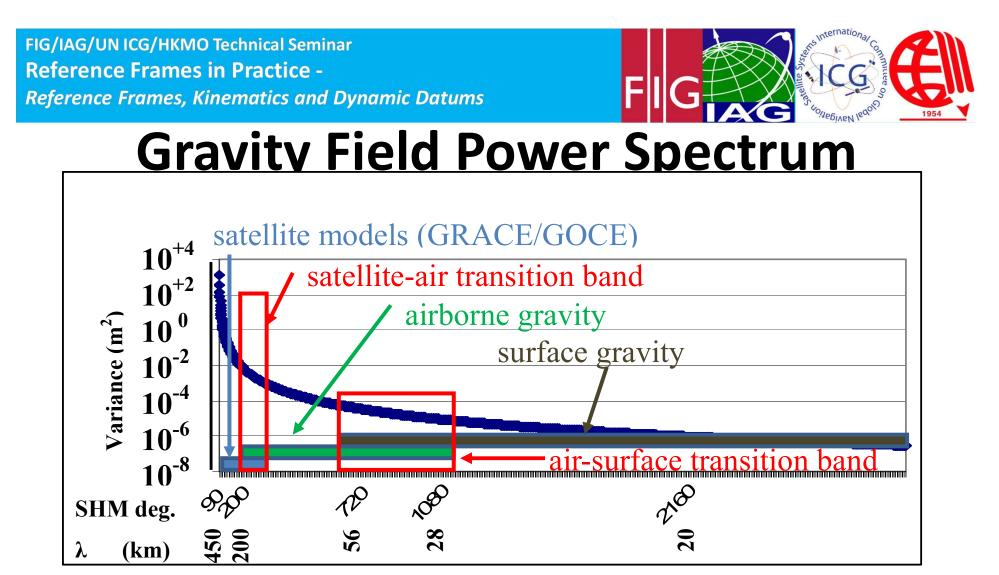




Implementation

- Foundation CORS tied to IGS solutions
- Reprocessing yields consistent CORS coordinates and velocities
- Bench Marks are then adjusted to fit CORS control
- GNSS/OPUS coordinates supersede bench mark values
- Velocities applied to revert back to datum epoch (2022.0)
- Effectively provides "fixed" plate & state plane coordinates
- Permits use for RTK positioning at current epoch






Power Spectrum plot of gravity field (blue line). Most power is at longest wavelengths (λ) at left on the lowest degree harmonics, where satellite (light blue bar) data dominate. Surface data (brown bar) contain the shortest to the right. Aerogravity (green bar) overlaps both parts of spectrum (red boxes).





GRAV-D Project Overview

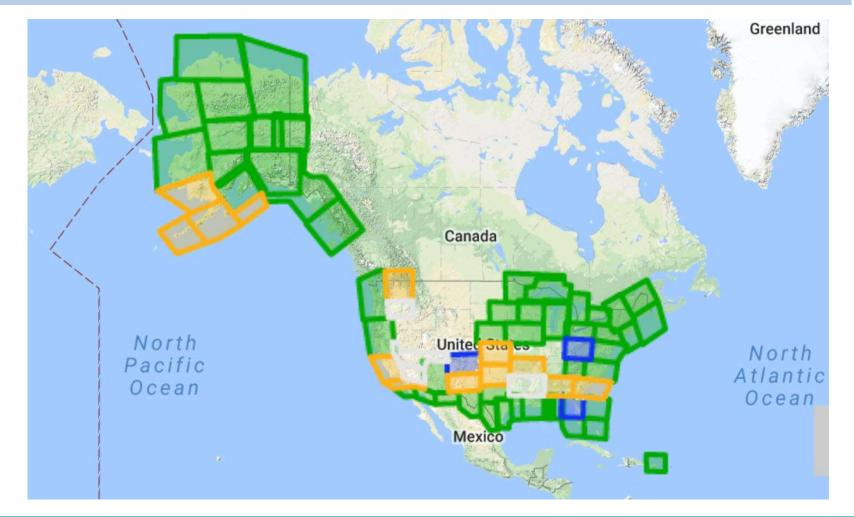


- **Overall Target**: orthometric heights accurate to 2 cm from GNSS and a geoid model
- **GRAV-D Objective**: Create gravimetric geoid accurate to 1 cm where possible using airborne gravity data
- **GRAV-D**: two phases
 - Airborne gravity survey of entire country and its holdings
 - Long-term monitoring of geoid change





GRAV-D Status 5-2-18: 67%







Summary

- Existing datums have meter level errors and must be replaced
- Four new TRF's: NATRF, CATRF, PATRF, MATRF
- NAPGD2022 will cover three areas in each of the frames
- Time dependent orthometric heights will be developed
- Bench mark control (passive) will be replaced by GNSS access
- GRAV-D derived aerogravity will ensure NAPGD 2022 continuity and time varying component





Questions?

Daniel R. Roman Ph.D. +1-240-533-9673 dan.roman@noaa.gov



Istanbul, Turkey 4-5 May 2018 28